

# M54 to M6 Link Road TR010054

# 8.8 P(A) Draft Statement of Common Ground with Environment Agency

APFP Regulation 5(2)(q)

Planning Act 2008

Infrastructure Planning (Applications: Prescribed Forms and Procedure) Regulations 2009

Volume 8

February 2021



#### Infrastructure Planning

Planning Act 2008

## The Infrastructure Planning (Applications: Prescribed Forms and Procedure) Regulations 2009

## M54 to M6 Link Road Development Consent Order 202[]

### 8.8 P(A) Draft Statement of Common Ground with Environment Agency

Regulation Number	Regulation 5(2)(q)
Planning Inspectorate Scheme	TR010054
Reference	
Application Document Reference	8.8 P(A)
Author	M54 to M6 Link Road Project Team and
	Highways England

Version	Date	Status of Version
5 (P07)	12 February 2021	Issue to the ExA for Deadline 6



#### STATEMENT OF COMMON GROUND

This Statement of Common Ground has been prepared and agreed by (1) Highways England Company Limited and (2) Environment Agency.

Signed..... **Andrew Kelly Project Manager** on behalf of Highways England Date: [DATE]

Signed..... [NAME] [POSITION] on behalf of Environment Agency

Date: [DATE]



#### **Table of contents**

Cha	pter	Pages
1	Introduction	1
1.1	Purpose of this document	1
1.2	Parties to this Statement of Common Ground	1
1.3	Terminology	2
2	Record of Engagement	3
3	Issues	11
3.1	Introduction and General Matters	11
3.2	Issues related to the Environmental Statement (ES)	12
3.3	Issues related to other documents	50
List	of Tables	
Table	e 2.1: Record of Engagement	3
Table	e 3.1: Issues Related to the Environmental Statement	12
Table	e 3.2: Issues Related to Other Relevant Documents	50

#### **List of Figures**

Figure 1: Proposed watercourses

#### **List of Appendices**

Appendix A: Initials and details of individuals involved.

Appendix B: Further analysis to support the Applicant's response



#### 1 Introduction

#### 1.1 Purpose of this document

- 1.1.1 This Statement of Common Ground ('SoCG') has been prepared in respect of an application for a Development Consent Order ('the Application') under section 37 of the Planning Act 2008 ('PA 2008') for the proposed M54 to M6 Link Road ('the Scheme') made by Highways England Company Limited ('Highways England') to the Secretary of State for Transport ('Secretary of State').
- 1.1.2 This SoCG does not seek to replicate information which is available elsewhere within the Application documents. All documents are available on the Planning Inspectorate website.
- 1.1.3 This SoCG has been produced to confirm to the Examining Authority where agreement has been reached between the parties to it, and where agreement has not (yet) been reached. SoCGs are an established means in the planning process of allowing all parties to identify and so focus on specific issues that may need to be addressed during the examination.
- 1.1.4 This SoCG has been drafted by Highways England based on correspondence with the Environment Agency during the development of the Scheme and records Highways England's current understanding of the matters agreed and not agreed.
- 1.1.5 The first draft of this SoCG was provided to the Environment Agency on 27 March 2020. On 24 June 2020 the Environment Agency confirmed that they did not require any amendments to the SoCG. A revised SoCG was issued to the Environment Agency on 24 August to account for matters that have evolved since March 2020. Comments were received on 3 September and 16 September 2020. A revised draft was provided to the Environment Agency on 30 October 2020 to address comments received, a virtual meeting was held on 19 November to discuss those issues which remained outstanding. A revised draft was submitted to the Environment Agency on 22 December 2020 but has not yet been approved by the Environment Agency. Highways England will continue to work to finalise the contents of this SoCG at the earliest opportunity as the Application proceeds through the Examination process.

#### 1.2 Parties to this Statement of Common Ground

- 1.2.1 This SoCG has been prepared by (1) Highways England as the Applicant and (2) Environment Agency (also referred to as 'EA' in this SoCG).
- 1.2.2 Highways England became the Government-owned Strategic Highways Company on 1 April 2015. It is the highway authority in England for the strategic road network and has the necessary powers and duties to operate, manage, maintain and enhance the network. Regulatory powers remain with the Secretary of State. The legislation establishing Highways England made provision for all legal rights and obligations of the Highways Agency, including in respect of the Application, to be conferred upon or assumed by Highways England.

Planning Inspectorate Scheme Ref: TR010054 Application Document Ref : TR010054/APP/8.8P(A)



- 1.2.3 The Environment Agency is an executive non-departmental public body, sponsored by the Department for Environment, Food and Rural Affairs with the stated purpose "to protect or enhance the environment, taken as a whole". Within England it is responsible for:
  - regulating major industry and waste;
  - treatment of contaminated land;
  - · water quality and resources;
  - fisheries;
  - some inland river, estuary and harbour navigations;
  - conservation and ecology; and
  - managing the risk of flooding from main rivers, reservoirs, estuaries and the sea.

#### 1.3 Terminology

- 1.3.1 In the tables in the Issues chapter of this SoCG, 'Not Agreed' indicates a final position. 'Under discussion' indicates where these points will be the subject of ongoing discussion wherever possible to resolve, or refine, the extent of disagreement between the parties. 'Agreed' indicates where the issue has been resolved.
- 1.3.2 It can be taken that any matters not specifically referred to in the Issues chapter of this SoCG are not of material interest or relevance to the Environment Agency, and therefore have not been the subject of any discussions between the parties. As such, those matters can be read as agreed, only to the extent that they are either not of material interest or relevance to the Environment Agency.



### 2 Record of Engagement

2.1.1 A summary of the meetings and correspondence that has taken place between Highways England and the Environment Agency in relation to the Application is outlined in Table 2.1. A list of the initials, names, role and organisation of the people mentioned in the Table is included at Appendix A.

**Table 2.1: Record of Engagement** 

Date	Form of correspondence	Key topics discussed and key outcomes			
31/01/2019	Email from TP (AECOM) to General Enquiries (EA)	Advising of Scheme, providing details and requesting to set up for discretionary advice service.			
11/02/19	Letter from JF (EA) to GB (Planning Inspectorate)	Scoping response re Scoping Opinion sought on 14/01/2019 requesting hydraulic assessment, a detailed FRA, WFDa, a waste management plan and highlighting need for a Flood Risk Activity Permit.			
14/02/2019	Email from JF (EA) to TP (AECOM)	Attaching scoping response and responding to request in email of 31/01/2019.			
05/03/2019 - 02/05/2019	Emails (Multiple)	Multiple e-mails between TP & JF setting up discretionary advice service and initial meeting.			
09/05/19	9 Initial meeting with JF, IC, SBal, RB, KH, PB, (EA), TB (Amey), DL, AS, HH, DH, DT, OT, SB, Sba (AECOM)	EA representatives included: Planning Specialist, Flood Risk, Groundwater and Contaminated Land, Biodiversity. Discussed flood risk, drainage design, groundwater and contaminated land and water quality.			
		Ongoing flood modelling discussed, and agreement on the percentage of climate change to be used during the modelling.			
		Drainage design presented that flows will be attenuated through attenuation ponds, sized for 100 year ply 40% climate change flows. EA unaware of further constraints in the area.			
		The outline of the ground investigation which will start in June was presented. Agreed know constraints of historic landfill located near J11 M6, west of A460.			
		Water quality monitoring was outlined, with the data being used to inform the assessment and the HAWRAT calculations.			
		EA stated that shallow and deeper aquifer in the area, and avoidance of contamination would be needed during construction. AECOM stated that this risk would be managed by the use of CEMP during construction.			
		Regarding permits, EA stated that it is a two-month time period for determination of consents. Dewatering will need			



Date	Form of correspondence	Key topics discussed and key outcomes		
		to be permitted. Consideration of whether permits can be included in DCO application.		
17/05/19	Email from JF (EA) to (AECOM)	Confirmation that an allowance for the 50% climate change flood event should be accounted for when considering fluvial flood risk.		
23/05/2019	Email from TP (AECOM) to JF (EA)	Attaching minutes of meeting on 09/05/19 and PPT presentation. Agreement to EA's suggested scope summary subject to minor amendments. Advising of and inviting JF to initial meeting with Staffordshire County Council (SCC) as Lead Local Flood Authority (LLFA).		
24/05/19 to 05/06/19	Letter sent to EA by Highways England in relation to section 42(1)(d) and 44 of the PA 2008.	Letter sent to EA to inform them of statutory consultation period in relation to the Scheme.		
04/06/2019	Email from TP (AECOM) to JF (EA)	Attaching form for payment for discretionary advice. Enquiring whether EA received S42 consultation brochure.		
14/06/2019	Email from TP (AECOM) to JF (EA)	Asking that EA review a draft of WFDa and asking for comments on previous minutes.		
05/07/19	Email from JF (EA) to AK (HE)	Section 42 consultation comments on the Preliminary Environmental Information Report.		
18/07/19	Meeting with JF, KH, KY (EA), HH, Sba, DH, AB, TP, AS	The FRA progress was presented, with the drainage design on a watercourse by watercourse basis. All the watercourses were scoped in from a WFD perspective.		
	(AECOM)	Watercourse 1 – no impact to culvert.		
		Watercourse 2 – noted that the approximately 180m long culvert was not desirable and should be minimised but permitting authority is LLFA (SCC) and not the EA.		
		Watercourse 3 – a 2m weir is proposed to maintain water levels within the Lower Pool and Hilton Hall Ponds. There is historically a weir structure here for that purpose. EA stated a weir is undesirable, but the permitting authority is LLFA (SCC) and not the EA.		
		Watercourse 4 – loss of Brookfield Farm pond has no impact on flood risk, and pond is offline to the watercourse.		
		Watercourse 5 – discussion on the design of the watercourse crossing. This would need to be consented by LLFA, so suggested a meeting with EA/LLFA SCC/AECOM required.		
		Watercourse 6 & 7 – no concerns from flood risk.		
		DH requested details on a borehole received in scoping report data request, but not later requests. Clarity sought.		
		KY confirmed no EA permits would be required for any FZ3 works. All permits to come from LLFA (SCC).		



Date	Form of correspondence	Key topics discussed and key outcomes			
26/07/2019	Email from AS (AECOM) to JF (EA)	Sending and agreeing dates for meeting with AECOM, EA and LLFA to discuss watercourse crossings. Requesting that EA hydromorphologist is present.			
02/08/2019	Email from DH (AECOM) to KH, JF (EA)	Seeking agreement on scoping out Mill Ride Country Sports Fishery and former sand and gravel pits/ponds, Watercourse 8 and all Abstractions more than 2km from the Scheme boundary, and listed abstractions between 1km and 2km. Attaching abstraction information and setting out queries.			
02/08/2019	Email from AS (AECOM) to JF (ES)	Attaching slides of watercourse crossings for discussion at meeting on 06/08/2019.			
05/08/2019	Email from DH (AECOM) to JF (EA)	Re Timescales for receiving a response to abstraction query.			
08/08/2019	Email from JF (EA) to DH (AECOM)	Response to above stating would try to resolve quickly.			
06/08/2019	Meeting JF et al (EA), SL, CA (SCC), HH, Amc, TP, AS (AECOM) & HM (Tyler Grange)	Detailed update on watercourse crossing design proposals SCC require model scenarios. Update on Ecology and provision for mammals resulting from watercourse changes Update on Flood Risk.			
08/08/2019	Email from JF (EA) & TP & AS (AECOM)	Requesting an update on scheme progress and when DCO will be submitted.			
14/08/2019	Email from JF (EA) to AS (AECOM)	Attaching EA's comments on the watercourse crossing.			
28/08/2019	Email from AS (AECOM) to JF (EA)	Sent meeting minutes and presentation slides from meetings 18/07/19 and 06/08/19 for comment.			
02/09/2019	Email from DH (AECOM) to JF (EA)	Follow up requesting response to abstraction query mail of 08/08/2019.			
09/09/2019	E-mail from Enquiries_Westmids @environment- agency.gov.uk to DH (AECOM)	EA confirm no objection to scoping out of issues as stated in e-mail DH to EA 02/08/2019, and do not require further consideration of these matters.			
08/10/2019	Email from JF (EA) to AS/TP (AECOM)	Acknowledge receipt of minutes and requesting scheme update and when EA review of WDFa would be required.			
04/11/2019	Email from AS(AECOM) to JF (EA)	Responding to request for an update and stating WFDa for EA review end November, DCO submission will be the end of January 2020.			
11/11/2019 to 11/12/2019	Non-statutory Supplementary Consultation	Non-statutory consultation on the changes to the draft Order limits to ensure relevant stakeholders (including the EA) and those affected by the changes have an opportunity to make their views known. Changes included:			



Date	Form of	Key topics discussed and key outcomes		
	correspondence	They copied missing and may emissines		
		Inclusion of the full length of the existing A460 between M54 Junction 1 and M6 Junction 11 in the draft order limits.		
		Extension of the draft order limits to the south of the M54 to include Whitgreaves Wood.		
		Change to the draft order limits in the area to the north of the M54 between Junctions 1 and 2.		
		Removal of small areas that are no longer required.		
20/11/2019	Tel TP (AECOM) to EA Helpdesk	TP contacted EA helpdesk to obtain contact name of replacement of JF EA. Advisor from EA tried to contact KH EA and KY EA, not available. Provided contact e-mail of JF's line manager Jim.davies@environment-agency.gov.uk.		
20/11/2019	Email from TP (AECOM) to JD (EA) and swwmplanning@env ironment- agency.gov.uk	Attaching draft FRA and Hydraulic Model Report for review and requested comment by 11/12/2019.		
20/11/2019	Email from swwmplanning@env ironment- agency.gov.uk to TP (AECOM)	Auto response received from <a href="mailto:swwmplanning@environment-agency.gov.uk">swwmplanning@environment-agency.gov.uk</a> stating EA would endeavour to respond to you within 21 days.		
26/11/2019	Email from TP (AECOM) to JD (EA) and swwmplanning@env ironment- agency.gov.uk	Attaching WFDa for review and requesting comment by 17/12/2019.		
26/11/2019	Email from swwmplanning@env ironment- agency.gov.uk to TP (AECOM)	Auto response received from <a href="mailto:swwmplanning@environment-agency.gov.uk">swwmplanning@environment-agency.gov.uk</a> stating EA would endeavour to respond to you within 21 days.		
06/12/19	HH (AECOM) to JD (EA).	Notification of posting of accompanying model for the M54-M6 FRA to the EA on memory stick to EA office Fradley, password to encryption provided.		
12/12/19	Tel TP(AECOM) to EA helpdesk	Request contact with JD, or alternative contact within EA due to urgency of WFDa & FRA review. EA advisor confirmed will respond as soon as possible.		
13/12/19	Tel, AMM (EA) to TP (AECOM).	Discussed urgency of EA review of FRA and WFDa to enable response to be captured in DCO application, requested review and discussion of a Groundwater Technical note via telecon as soon as possible. Confirmed new EA contact as PG available to discuss the following week.		



Data	Farm of	Variation discussed and key systems
Date	Form of correspondence	Key topics discussed and key outcomes
18/12/19	Tel, PG (EA) to TP (AECOM).	Discussed urgency of EA review of FRA and WFDa to enable response to be captured in DCO application and requested review and discussion of a Groundwater Technical note via telecon as soon as possible. Agreed TN to be provided by AECOM 19/12/19, PG stated EA specialists not available until after the holidays.
19/12/2019	Email from TP (AECOM) to PG (EA)	Attaching a Technical Note re groundwater levels during construction and operation. Requesting a conference call to discuss in Jan 2020. Requesting comments again on the FRA and WFD asap. Advising that a draft SoCG will be sent for EA comment in early 2020.
20/12/2019	Email from RB (EA) to TP (AECOM)	Confirming receipt of groundwater technical note, enquiring about the ground investigation and confirming availability for a conference call on the 07/01/20 or 09/01/20.
20/12/2019	Email from AS (AECOM) to PG & RB (EA)	Arranging a conference call on 07/01/20 to discuss Groundwater Technical Note.
07/01/2020	Email from TP (AECOM) to PG & RB (EA)	Stating that no one from EA had joined conference call and requesting confirmation of their satisfaction with the approach and conclusions to the Groundwater Technical Note. Also asking for any comments/questions on the FRA and WFDa.
21/02/20	E-mail TP (AECOM) to PG (EA).	E-mail to confirm called to discuss approach to ongoing consultation. Will call again next week.
26/02/20	Tel. TP (AECOM) to PG (EA)	Discussed approach to on-going consultation. PG stated EA generally happy with the scheme and would defer to LLFA on all matters, providing advice to LLFA if required. Agreed TP to send all communications to LLFA and EA jointly going forward and EA would liaise with LLFA.
27/03/20	Email TP (AECOM) to PG (EA) and CA (SCC)	Notification that the Scheme had been accepted for examination by the Planning Inspectorate. Responses to comments on draft FRA and WFDa and how these were addressed prior to submission of the draft DCO. These responses are provided in a draft SoCG. A four-week period for review of the draft SOCG was requested.
27/04/20	Email from TP (AECOM) to PG (EA) and CA (SCC)	Request review and comment on draft SoCG sent on 27/03/20. Notified CA and PG that HE is extending the relevant representations period until 18/05/20. TP requested early sight of relevant representations if possible.
24/06/20	Request review and comment on the draft SoCG sent of 27/03/20. HE is looking to reach an agreement as far a possible prior to the examination. Offered to set up a conference call to discuss any areas where an agreem has yet to be reached with the relevant specialists.	



Date	Form of correspondence	Key topics discussed and key outcomes			
24/06/20	Email from PG (EA) to TP (AECOM)	Apologies for the delay in response. The EA does not require any amendments to the SoCG as produced.			
03/08/20	Email from JF (EA) to TP (AECOM)	Notification of return to work. Acknowledging that the ExA have requested an SoCG with the EA and enquiring on timescales for this and progress on this matter. The EA's hydromorphologist is currently looking at responses to matters raised to provide an update to the EA's position.			
		The EA will be working with the LLFA where appropriate to respond to First Written Questions as the EA have delegated responsibility of flood risk matters to the LLFA.			
03/08/20	Email from TP (AECOM) to JF (EA)	Forwarded latest correspondence with PG (EA) on the draft SoCG. Based on this last correspondence it was assumed the EA were in agreement with all issues. SoCG is currently being updated to reflect that and ensure that it covers all topics listed by the ExA. The SoCG will be reissued to the EA as soon as it has been reviewed.			
		Informed the EA that a number of design changes are currently being considered. Application document 8.3, Notification of proposed scheme changes attached to the email. All topic assessments are being reviewed and a technical note will be prepared to outline any implications of these design changes for the Environmental Statement. A further consultation exercise will be undertaken prior to the start of examination.			
		Confirm that there has been no confirmation of programme from the ExA yet though examination is anticipated to start in mid-October.			
21/08/20	Letter from HE to JF (EA)	Supplementary consultation letter sent.			
24/08/20	Email from AS (AECOM) to JF (EA)	Sent amended draft SoCG to EA for review following comments from PG.			
		Advise the EA that the ExA have released draft timescales for the examination.			
		Draw attention to the work undertaken following updates to the noise and air quality methodology.			
03/09/20	Email from JF (EA) to TP and AS (AECOM)	Comments on the draft SoCG in relation to Chapter 8: Biodiversity, Appendix 8.2: Biodiversity Metric Calculation, Appendix 13.4 WFD and Figure 13.1 which require ongoing discussion.			
16/09/20	Email from JF (EA) to AS (AECOM)	Comments on the draft SoCG, matters relating to Chapter 9: Geology and Soils, Chapter 10: Material Assets and Waste, Chapter 13: Road Drainage and the Water Environment, Appendix 13.1: Flood Risk Assessment and Appendix 13.2: Drainage Strategy are agreed.			

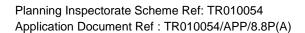


Date	Form of correspondence	Key topics discussed and key outcomes		
		Matters relating to Chapter 8: Biodiversity, Appendix 13.4 WFD are under discussion.		
		Advice provided with regards to consents and licences.		
21/09/20	Email from JF (EA) to AK (HE)	EA have no objections to the changes to the scheme as detailed.		
		The only point of note is that Change 7 proposes reducing the land required for environmental mitigation which is of concern because to date the scheme does not provide clear evidence of achieving no net loss to biodiversity and no details of it will achieve biodiversity net gain. It may be wise to keep this land included within the boundary to maximise opportunities available for mitigation / enhancement.		
15/10/20	Email from JF (EA) to AS (AECOM)	Checking of status of updates to SoCG.		
19/10/20	Email from AS	Currently progressing updates to the SoCG.		
	(AECOM) to JF (EA)	Requested contact details for colleague who provided comments on the WFD to allow us to clarify a number of points and ensure we fully understand the concerns raised.		
		The SoCG will be submitted to the EA prior to Deadline 1 however we recognise that there would be limited time to review the updated SoCG and therefore a number of points will remain under discussion. Request virtual meeting to discuss response week ending 30 <sup>th</sup> October.		
30/10/20	Email from AS (AECOM) to JF (EA)	Sent SoCG for review and comment.		
30/10/20	Email from JF (EA) to AS (AECOM)	Acknowledge receipt of SoCG.		
03/11/20	Email from JF (EA) to AS (AECOM)	Sent suggestion for amended text in Table 3.1 on the issue of the Flood Risk Assessment. These amendments relate to the responsibility of the LLFA and EA to comment on flood risk issues.		
04/11/20	Email from AS (AECOM) to JF (EA)	SoCG as submitted to the ExA on 03 November 2020 sent for information.		
		Request to set up a meeting to discuss any outstanding issues in the SoCG on 19 or 20 November.		
10/11/20	Email from JF (EA) to AS (AECOM)	Propose meeting on 19 November		
19/11/20	Virtual meeting JF, PB and SV (EA) and OT, NW, TP and AS (AECOM)	Meeting to discuss outstanding issues as set out in the SoCG. These relate to Biodiversity Net Gain, the impact and mitigation for the culverting of watercourses and the articles and requirements of the draft DCO. Two further issues agreed.		



Date	Form of correspondence	Key topics discussed and key outcomes	
07/12/20	Email from AS (AECOM) to JF (EA)	Sent meeting minutes, presentation slides and a copy of the document marked up during the meeting.	
22/12/20	Email from AS (AECOM) to JF (EA)	Sent updated SoCG for comment and WFD Summary Report for information and comment	
11/01/21	Email from JF (EA) to AS (AECOM)	Confirmed receipt of SoCG and WFD Summary Report and that these have been sent on to the appropriate specialists.	
		Enquire as to when the final SoCG will need to be submitted to the ExA.	
11/01/21	Email from AS (AECOM) to JF (EA)	Confirm the final deadline for signed Statements of Common Ground is 7 April 2021 (Deadline 8).	
01/02/21	Email from AS (AECOM) to JF (EA)	Request comments on SoCG prior to Deadline 6 following release of the Third Round of Written Questions.	
05/02/21	Email from JF (EA) to AS (AECOM)	Sent updated comments on the WFD elements of this scheme and the biodiversity metric.	

2.1.2 It is agreed that this is an accurate record of the key meetings and consultation undertaken between (1) Highways England and (2) Environment Agency in relation to the issues addressed in this SoCG.





#### 3 Issues

#### 3.1 Introduction and General Matters

- 3.1.1 This chapter sets out the 'issues' which are agreed, not agreed, or are under discussion between the Environment Agency and Highways England.
- 3.1.2 The progress note submitted by the Planning Inspectorate on the 20 July 2020 under Section 88 of the PA 2008 (as amended) and Rules 5 and 17 of the Infrastructure Planning (Examination Procedure) Rules 2010, sets out in Annex B the Examining Authority's (ExA) 'Initial Assessment of Principle Issues'. In Annex C the Planning Inspectorate sets out a list of SoCG that the ExA request Highways England to enter into with a number of parties including the Environment Agency.
- 3.1.3 The ExA requested the SoCG between the Environment Agency and Highways England to cover the following issues:
  - Water environment effects, including abstraction and discharge.
  - Drainage including provision for containment and treatment /disposal of contaminated run-off.
  - Waste management issues, including permitting and formal exemption requirements, and the likelihood that any such requirements outside the DCO process may be obtained.
  - The dDCO provisions and requirements including future procedures for approval of details.



#### 3.2 Issues related to the Environmental Statement (ES)

Table 3.1: Issues Related to the Environmental Statement

ES Chapter				Highways England Response	Status	Agreement likely?	
	Reference	section	Comment			APP?1	IP?
Appendix 8.2: Biodiversity Metric Calculation		Biodiversity Metric Calculation	The biodiversity net gain assessment report doesn't include any details of river morph units. The Environment Agency do not agree that additional creation of hedgerow habitats is a suitable enhancement for the loss of watercourse habitats. Furthermore, the report concludes that the biodiversity units would be 4.99% in net loss, although this is considered as no overall net loss of the biodiversity. This should be clarified.  Following discussions at the meeting held on the 19 November, the EA are content to defer detailed assessment on the adequacy of the application	A biodiversity metric calculation undertaken for the Application submitted in January 2020 was based on the method published by Defra in Biodiversity Offsetting Pilots Technical Paper: the metric for the biodiversity offsetting pilot in England (Defra, 2012), to determine effects of the Scheme. This methodology provided an overall net losses/ gains figure and did not separate out area habitats, linear habitats and rivers.  Proposed changes to the Scheme formally submitted and adopted in October 2020 alter the impact of the Scheme on some existing habitats and allow for retention and restoration of selected areas. A re-calculation using Defra Metric 2.0 has been undertaken by the Applicant and submitted to the inspectorate as a revision of Appendix 8.2: .Biodiversity Metric Calculations [AS-103/6.3] The Biodiversity Metric	Agreed	Agreed	Agreed

<sup>&</sup>lt;sup>1</sup> Indication on likelihood that the matter will be agreed by the close of the Examination period as rated by the Applicant (app) and the Interested Party (IP). Dark green = agreed, Light green = high likelihood of agreement, orange = medium likelihood of agreement, red = low likelihood of agreement. Inserted as one column here as most issues raised already agreed.



ES Chapter	Paragraph	Sub-	Environment Agency	Highways England Response	Status	Agreeme	ent likely?
	Reference	section	Comment			APP? <sup>1</sup>	IP?
			of the biodiversity metric to Natural England.	Calculations Version 3 (Appendix 8.2 [AS-103/6.3]) show that following completion of the Scheme, total biodiversity units would be marginally higher, with an area based gain of 2.21% of units, a linear based gain of 29.01% and a gain of 2.23% of river based units no loss or gain. The Scheme is within the range -5 % to +5 % for area based habitats (woodland, grassland etc.) which can be classed as no net loss in accordance with Table 11.9 of CIRIA C776a Good practice principles for development (Ref 8.47).			
				It should be noted that Highways England's project team for the M54 to M6 link road has submitted an application for funding from the 'designated fund' for an initial feasibility study to identify opportunities and appropriate sites which could be improved to provide biodiversity net gains to be delivered on land outside of the Order limits in partnership with key stakeholders and landowners. This funding application has been successful, and the feasibility study is underway. However, this process is separate from the Application and its success or otherwise is not a material consideration for decision making on the Application.			



ES Chapter	Paragraph	Sub-	Environment Agency	Highways England Response	Status	Agreeme	ent likely?
	Reference	section	Comment			APP? <sup>1</sup>	IP?
Chapter 9: Geology and Soils [APP- 048/6.1]		Geology and soils	Chapter 9 of the ES shows that site investigations and assessment over the summer of 2019 did not reveal much in terms of contaminated land or groundwater (other than some ubiquitous PAHs and metals), even though Made Ground was confirmed at various locations across the Scheme's footprint (especially at either end, as a result of previous M6 and M54 motorway construction and Hilton colliery) and groundwater was found at all locations monitored (albeit at various depths, see Table 9.12). We agree with the conceptual model set out, incl. likely sources, pathways and Controlled Water receptors and as such the resulting risk assessment as summarised in Section 9.6.38 seems appropriate, i.e. there appears to be negligible risk to identified receptors from organic contaminants and only a very low risk from metals including cadmium, chromium, copper, nickel and zinc, negating the	This is noted by Highways England. Mitigation measures related to Chapter 9: Geology and Soils are set out in the OEMP [APP-218/6.11], the delivery of which is a Requirement of the draft DCO.	Agreed	Agreed	Agreed



ES Chapter	Paragraph	Sub-	<b>Environment Agency</b>	Highways England Response	Status	Agreeme	nt likely?
	Reference	section	Comment			APP? <sup>1</sup>	IP?
			need for further monitoring and/or remediation.				
			Furthermore, the pollution mitigation measures to be incorporated in the design, construction and operation of the proposed Scheme as set out in Section 9.8 (and the OEMP) are all sound and based on good practice and regulation (e.g. the production of an earthworks strategy, pollution 'discovery' plan, materials management plan, piling risk assessment where needed, road drainage controls, water management plan etc).				
Chapter 10: Material Assets and Waste [APP- 049/6.1]	-	Material assets and waste	The EA is content that the Environmental Statement appropriately assesses the effect of the Scheme on material assets and waste and that impacts would be managed through adherence to mitigation measures detailed in the OEMP.	Delivery of the OEMP [APP-218/Volume 6.11] is a Requirement in the draft DCO.	Agreed	Agreed	Agreed
Chapter 13: Road Drainage and the	-	Road drainage and the water	The EA are content that the Environmental Statement appropriately assesses the effect of the Scheme on road drainage and the water	Delivery of the OEMP [APP-218/Volume 6.11] is a Requirement in the draft DCO.	Agreed	Agreed	Agreed

Planning Inspectorate Scheme Ref: TR010054

Application Document Ref: TR010054/APP/8.8P(A)



ES Chapter	Paragraph	Sub-	<b>Environment Agency</b>	Highways England Response	Status	Agreement likely?	
	Reference	section	Comment			APP?1	IP?
Water Environment		environmen	environment and that impacts would be managed through				
		l	adherence to mitigation				
[APP-52/ 6.1]			measures detailed in the OEMP.				
Appendix 13.1 Flood Risk Assessment [APP-200/ 6.3]		Flood risk	The EA is to provide comments on flooding with regards to the Latherford Brook only (Watercourse 5), as this has a mapped floodplain. We have no objection to the assessment of flood risk in relation to this watercourse, subject to the land acquisition agreement proposed within para 4.2.8 of the FRA going ahead. We will work with the LLFA where this would be beneficial.	Noted. The land referred to in para 4.2.8 affected by the change in floodplain is within the Scheme boundary (includes areas of plots 5/11i, 5/22 and 5/23 as shown on the Land Plans [AS-065/2.2]) and is to be purchased to allow other environmental mitigation and compensation measures to be implemented, including the woodland planting proposed to compensate for the impact on ancient woodland.	Agreed	Agreed	Agreed
Appendix 13.2 Drainage Strategy [APP201/ 6.3]	-	Drainage – discharge rates	The EA considers that the drainage strategy as reported in Appendix 13.2 of the ES, utilises an appropriate discharge rate.	The discharge rate was agreed with the LLFA in June 2019 and further discussed and agreed in a joint meeting with the LLFA and Environment Agency in July 2019. As reported in Appendix 13.2 [APP-201/ 6.3] a discharge rate of 5 l/s/ha has been agreed.	Agreed	Agreed	Agreed
Appendix 13.2 Drainage Strategy [APP-	-	Drainage – climate change allowance	The EA is content with the climate change allowance provided for attenuation features as outlined in the drainage	Attenuation within SuDS features has been provided to ensure no flooding in a 1 in 100 year + 40% climate change allowance return period event as	Agreed	Agreed	Agreed



ES Chapter	Paragraph	Sub-	Environment Agency	Highways England Response	Status	Agreeme	ent likely?
	Reference	section	Comment			APP?1	IP?
201/Volume 6.3]			strategy, Appendix 13.2 of the ES.	reported in the. Drainage Strategy, Appendix 13.2 of the ES [APP-201/ 6.3].			
Appendix 13.4: Water Framework Directive Assessment [APP-203/ 6.3].	Para 5.4.14	Mitigation measures	The reports provided state that 'Within the constraints of the Scheme, mitigation for the loss of aquatic habitats includes provision of 12 new ecological mitigation ponds and a total of 408 m of watercourse habitat'. We were not able to find any documents detailing these enhancements.  [Following Highways England's response the EA will review information provided and will provide additional text to include here on the EA's position.]	The measures described are embedded mitigation measures for the loss of ponds and impacts on watercourses as a result of the construction of the Scheme, not enhancement measures. These mitigation measures are outlined in Chapter 8: Biodiversity of the ES [APP-047/6.1], Chapter 13: Road Drainage and the Water Environment [APP-052/6.1] illustrated in Figures 2.1 to 2.7 of the ES [APP-057 to 063/6.2] and set out in the Outline Environmental Management Plan Table 3.4, D-WAT1 to D-WAT6 and D-BIO1. These measures are secured through Requirement 3 of the draft DCO [APP-018/3.1 and subsequent revisions] and focus on mitigation to reduce the impact of culverting, the diversions of watercourses to those culverts and the creation of new ditchcourses and pond habitats.  Further detail of the mitigation for culverts and compensation for the loss of riparian habitat is provided in Chapter 8: Biodiversity [AS-083/6.1], Chapter 13: Road Drainage and the Water Environment [APP-052/6.1], Appendix	Under discussion	High	High



ES Chapter	Paragraph	Sub-	Environment Agency	Highways England Response	Status	Agreeme	nt likely?
	Reference	section	Comment			APP?1	IP?
				13.2 Drainage Strategy [APP-201/6.3], Figure 2.1 of the ES Draft Environmental Masterplan Overview [APP-057/6.2], and Outline Drainage Works [AS-072/2.11] (see Sheets 3-5). However, to support the interpretation of the environmental commitments made and to help illustrate what the proposals aspire to provide, Highways England has prepared an additional figure, Figure 1: Proposed Watercourse which is appended to this SoCG. Although the detailed design of new ditchcourses, channel diversions and realignments will be done during the detailed design stage, and will be site specific, (a figure will be produced and provided to support this ongoing discussion), to illustrate project aspiration in terms of ditchcourse and existing channel diversion/realignment design.			
				Following the result of 2020 great crested newt (GCN) surveys these mitigation measures have been reviewed and amended as appropriate. The surveys confirmed the likely absence of GCN in those ponds which would be lost as a result of the Scheme. As no ponds known to support GCN would be lost the replacement of pond habitat is only required at an			



ES Chapter	Paragraph	Sub-	Environment Agency	Highways England Response	Status	Agreem	ent likely?
	Reference	section	Comment			APP?1	IP?
				approximate ratio of 1:1. Seven ponds would be lost as a result of the Scheme, with the partial loss of two further ponds. Therefore, eight ponds and suitable terrestrial habitats are proposed to replace this lost habitat as well as forming part of a mosaic of a habitats to support protected species such as bats. Chapter 8: Biodiversity (Version 3) [AS-083/6.1] and Figure 2.1 to 2.7 (Version 2) [AS-086 to 092/6.2] of the ES and the OEMP (Version 3) [AS-112/6.11] have been updated and issued to the Examining Authority on 8 October 2020. As before these mitigation measures are secured through Requirement 3 of the draft DCO [APP-018/3.1 and subsequent revisions].  A summary of the WFD Assessment has been produced which sets out the impact on each of the WFD criteria for each watercourse, how this impact is mitigated and where this is secured by the DCO. This was submitted to the EA for comment on 22 December 2020.  Tables 3 and 4 in Appendix B are extracts from the WFD Summary Report and detail the balance of impact and mitigation proposed.			



ES Chapter	Paragraph	Sub-	Environment Agency	Highways England Response	Status	Agreeme	nt likely?
	Reference	section	Comment			APP?1	IP?
Appendix 13.4: Water Framework Directive Assessment [APP-203/ 6.3].		Impact of culverting	As set out in Table 2 in this SoCG, of the Watercourses within the Scheme boundary which form part of the Penk from Source to Saredon Brook (GB104028046740) only Watercourse 2 would be impacted by the Scheme. As Watercourse 1 and 2 are in the same WFD waterbody catchment, the 75m of new channel associated with Watercourse 1 would act as mitigation for the impact on Watercourse 2. This would leave 111 m of watercourse impacted by the work which is not mitigated.  [EA to confirm whether they are content that the Scheme is WFD compliant.]	As set out in Table 3 in this SoCG the Scheme would result in the loss of 335m of channel in Watercourse 2 as a result of the need to culvert the watercourse in this location. However, the realignment of Watercourse 2 and the new drainage channels proposed would provide approximately 187m of new channel. This would leave 148m of channel not mitigated.  Combining this with the additional 75 m of channel associated with the drainage pond and Watercourse 1 would result in 73m of watercourse impacted by the work which is not mitigated within the Penk from Source to Saredon Brook (GB104028046740) catchment.  Para 3.1.24 to 3.1.26 of the WFD Summary report acknowledges that there would be some loss of existing channel habitat but that this loss is unavoidable and unlikely to have significant detriment to the overall condition and value of the River Penk (from Source to Saredon Brook) water body and is therefore WFD compliant.	Under discussion	High	High



ES Chapter	Paragraph	Sub-	Environment Agency	Highways England Response	Status	Agreeme	nt likely?
	Reference	section	Comment			APP?1	IP?
Appendix 13.4 Water Framework Directive of the ES [APP- 203/6.3]	Paragraph 5.4.3 Section 5 Mitigation Measures	Drainage Strategy - mitigation	No details provided for the proposed Drainage Strategy, this detail appears under section 5.5.1 Environmental Enhancement Opportunities, even though its mitigation not enhancement. There is no detail on how the Drainage strategy will be managed long-term to monitor the quality of the water being discharged or maintained in perpetuity to ensure no detriment to water quality under WFD.  Following the explanation provided, the EA is content that the proposed drainage will be managed by Highways England as part of standard operating protocols. It is also noted that water quality monitoring of highway outfalls is not routine, no additional monitoring is requested for this scheme.	Appendix 13.4 Water Framework Directive is a technical appendix to the Environmental Statement [APP-203/ 6.3]. As referred to in paragraph 5.4.5 and elsewhere within the report, a separate Drainage Strategy (i.e. Appendix 13.2 of the Environmental Statement [APP-201/6.3]) has been produced. Para 5.4.5 summarises the Drainage Strategy, although does not include details of management. Management of SuDS and the drainage would be undertaken by Highways England and their management partners according to standard methods and operating protocols. Water quality monitoring is not considered necessary as the treatment train has been developed using best practice risk assessment guidance, for which the Environment Agency was involved in the development (i.e. HEWRAT and M- BAT). Water quality monitoring of highway outfalls is not something that is done routinely across the UK. However, the Environment Agency's own network of monitoring stations could potentially be used to detect if there are any changes once the Scheme has been constructed and opened to traffic.	Agreed	Agreed	Agreed



ES Chapter	Paragraph	Sub-	<b>Environment Agency</b>	Highways England Response	Status	Agreeme	ent likely?
	Reference	section	Comment			APP?1	IP?
Appendix 13.4 Water Framework Directive of the ES [APP- 203/6.3]		Drainage strategy – water quality	The Environment Agency have further concerns regarding the water quality within the proposed 408m of watercourse if these are part of the SUDs network for the road. It would be difficult to say the scheme is WFD complaint without seeing these details.  Following Highways England's Response and discussions at the meeting held on the 11th of November, the EA are content that the water quality within the ditches proposed as part of the SUDs would convey treated runoff and that the water quality risk has been assessed in the HEWRAT assessment, Appendix 13.3 of the ES.	Commitment D-WAT6 in the OEMP [APP-218/6.11 and subsequent revisions] states that the ditchcourses would convey treated runoff to the receiving watercourses from new treatment ponds. As shown on the Outline Drainage Works figures [AS-072/2.11] (Sheets 3-5), these would be provided for drainage ponds 1 to 4 (currently the outfall from Pond 5 would be a pipe and engineered outfall, but options to include a cascade ditch arrangement are being considered to see if these are practical and cost effective). Having the final discharge from these treatment drainage ponds conveyed by an open ditchcourse is more sustainable avoiding the need to construct a new engineered outfall supported by concrete headwalls, whilst also encouraging greater connectivity between the existing watercourse network and the Sustainable Drainage Systems (SuDS) being proposed as part of the Scheme. Given the environmental benefits of this design Highways England would expect the Environment Agency to welcome this rather than conventional drainage options.  The proposed operational phase surface water drainage strategy is described in	Agreed	Agreed	Agreed



ES Chapter	Paragraph	Sub-	Environment Agency	Highways England Response	Status	Agreeme	ent likely?
	Reference	section	Comment			APP? <sup>1</sup>	IP?
				Appendix 13.2: Drainage Strategy [APP-201/6.3] and summarised in paragraphs 13.8.11 to 13.8.20 of Chapter 13 of the ES [APP-052/6.1]. Appendix 13.3: Assessment of Routine Road Runoff and Accidental Spillage Risk (HEWRAT) [APP-202/6.3] presents full details of the water quality risk assessment that has been carried out, which is summarised in paragraphs 13.9.57 to 77 of Chapter 13 of the ES [APP-052/6.1]. Appendix 13.4: Water Framework Directive Assessment [APP-203/6.3] also includes consideration of surface water drainage proposals and the assessment carried out.			
				The previous estimates of the new ditchcourses failed to include the ditch to Watercourse 1 and thus the total length is in fact 483 m of new ditchcourses as opposed to 408 m reported in the ES and associated appendices. This includes 75 m of ditch to Watercourse 1, 32 m to Watercourse 2, 280 m to and from Pond 3 to Watercourse 3, and 96 m to and from Pond 4 to Watercourse 4. In addition, it should be noted that the Scheme will also provide new channels for Watercourse 2 (where it is diverted) and Watercourse 3 (due to the relocation of the impoundment to Lower			



ES Chapter	Paragraph	Sub-	Environment Agency	Highways England Response	Status	Agreeme	ent likely?
	Reference	section	Comment			APP? <sup>1</sup>	IP?
				Pool), which will also be designed to improve upon the current channel form, with the lengths provided to be confirmed through detailed design and thus not included in the 483 m length stated above (with the recent proposed Scheme design changes 323 m of existing watercourse will be culverted, and a further 30 m affected by the new bridge crossing Watercourse 5 (Latherford Brook).  The proposed road drainage networks 5, 8 and 10 (i.e. to Watercourses 2, 3 and 4, respectively) are not reliant on the proposed ditchcourses to provide treatment of highway runoff. Treatment of highway runoff from road drainage network 3 (to Watercourses 1) will primarily be from the proposed wet pond. However, to ensure adequate treatment is provided the proposed ditchcourse from Pond 1 is required to provide some treatment. Overall, as the flow within these ditchcourses will come from highway surfaces via a treatment train, water quality will be influenced by the type and range of chemical compounds that may be found in highway runoff. However, the proposed ditchcourse will still provide biodiversity benefits, and are preferred to			



ES Chapter	Paragraph	Sub-	Environment Agency	Highways England Response	Status	Agreement likely?	
	Reference	section	Comment			APP?1	IP?
				discharging water from the treatment pond via a pipe and new engineered headwall. In addition, although direct comparison between the existing highway alignments and the Scheme is not straight forward (for instance due to the remodelling if M54 Junction 1) the provision of new treatment measures where none currently exist will provide some improvement in water quality along local watercourses (in particular Watercourse 2 and Watercourse 6).			
Appendix 13.4 Water Framework Directive of the ES [APP- 203/Volume 6.3]	Para 5.4.4, Section 5.4	Mitigation measures	The WFD should include a commitment to proposed enhancements to realigned and retained watercourses.  [EA to confirm that the mitigation measures set out in the OEMP are adequate]	The commitment to provide morphological and ecological enhancement on current channel form where possible, is set out in D-WAT2 to D-WAT6 of the Outline Environmental Management Plan (OEMP) and secured through the requirements of the draft DCO. The latest version of the OEMP can be found on the Planning Inspectorate website here: https://infrastructure.planninginspectorat e.gov.uk/wp-content/ipc/uploads/projects/TR010054/TR010054-000863-TR010054%20APP%206.11%20Outline %20Environmental%20Management%2 OPlan%20V4%20-%20clean.pdf .	Under discussion	High	High



ES Chapter	Paragraph	Sub- section	Environment Agency Comment	Highways England Response	Status	Agreement likely?		
	Reference					APP?1	IP?	
Appendix 13.4 Water Framework Directive of the ES [APP- 203/ 6.3]	Para 5.5.1, Section 5.5	Drainage Strategy	The WFDa mentions the Drainage Strategy, SuDS Swales & Ditches. These are not enhancement measures these are mitigation measures to mitigate the potential impacts of the pollution from road runoff.  Following the Highways England response and the amendments to the WFD (prior to the submission of the DCO application), the EA is satisfied that SuDs are not being considered as enhancement measures.	This is a complex issue and depends on what is considered as the base environment. The baseline for the current assessment includes existing roads for which there is not necessarily any water quality treatment measures in place. Thus, the provision of new treatment measures on existing roads where none currently exist could be seen as an improvement, and thus enhancing the 'current' baseline. However, it is also accepted that this may be viewed as the Scheme belatedly addressing mitigation requirements that were not provided when existing roads were constructed, dealing with an existing pressure on a watercourse. Therefore, paragraph 5.5.1 Appendix 13.4 Water Framework Directive of the ES [APP-203/ 6.3] has been moved to the previous section on operation mitigation rather than be included under 'Environmental Enhancement Opportunities' in the final WFD Assessment.	Agreed	Agreed	Agreed	
Appendix 13.4 Water Framework Directive of	Para 5.5.2, Section 5.5	Mitigation and enhanceme nt measures	Ditches are not natural features they are proposed as part of the scheme to convey the water runoff from the road, while they can be designed to have some habitat value they are a	Rather than installing pipes to convey runoff from treatment ponds to existing watercourses the Scheme is committed to, wherever possible, providing new ditches. Furthermore, rather than construct uniform ditches of an	Agreed	Agreed	Agreed	

Planning Inspectorate Scheme Ref: TR010054

Application Document Ref: TR010054/APP/8.8P(A)



ES Chapter	Paragraph	Sub-	Environment Agency Comment	Highways England Response	Status	Agreement likely?	
	Reference	section				APP?1	IP?
the ES [APP-203/ 6.3]			separate habitat to the natural watercourses so do not constitute an enhancement.  Following the Highways England response provided and the amendment to the WFD (prior to the submission of the DCO application), the EA is satisfied that ditches are not being considered as enhancement measures.	unnatural character, the Scheme is committed to ensuring that each is designed with some asymmetry and variation in channel form in order to maximise any biodiversity benefits that they can provide. This goes beyond standard practice and is why it was included in this section on enhancement. The ditches would connect with existing watercourses and extent to the new attenuation ponds that are proposed. These ditches would therefore support local habitats and green corridors. However, it is accepted that this measure does not enhance an existing receptor and thus paragraph 5.5.2 Appendix 13.4 Water Framework Directive of the ES [APP-203/Volume 6.3] has been moved to the previous section on operation mitigation rather than be included under 'Environmental Enhancement Opportunities' in the final WFD Assessment.			
Appendix 13.4 Water Framework Directive of the ES [APP- 203/ 6.3]	Para 5.5.3, Section 5.5	Mitigation and enhanceme nt measures	The diversion of the existing channel to facilitate culverting, design and installation method of culverts are <b>not</b> an enhancement they are methods to mitigate some the detrimental impact from the proposal to	Paragraph 5.5.3 Appendix 13.4 Water Framework Directive of the ES [APP-203/ 6.3] has been moved to the operation mitigation section in the final WFD Assessment.  Further commentary has been included in the final WFD Assessment report	Agreed	Agreed	Agreed



ES Chapter Paragraph	Sub-		Highways England Response	Status	Agreement likely		
	Reference	section	Comment			APP?1	IP?
			modify the watercourse in order to facilitate engineering.  Environmental Enhancement is the increase or improvement in quality, value or extent of an environmental feature. For example the removal of the weir at watercourse 3 would provide an improvement to the existing biological and geomorphological function of that watercourse. The loss of open watercourse could be enhanced by improving the habitat and function a length of watercourse up or downstream greater than the length to be degraded by the culvert.  Following the Highways England response provided and the amendment to the WFD (prior to the submission of the DCO application), the EA is satisfied that mitigation measures are not being considered as enhancement measures.	(prior to the submission of the DCO application in January 2020) on enhancement opportunities and how this has been considered. However, Highways England are able to offer the following comments on Watercourses 2, 3 and 4 (that would be culverted) below:  Watercourse 2 within the Scheme boundary is the further most upstream reach and has the character of a ditch/drain and typical of those found in agricultural settings. For the Environmental Impact Assessment, the importance of the hydromorphology of Watercourse 2 is considered to be low, and from an ecological perspective the habitat is low-moderate (and of local importance only). The watercourse would be diverted and realigned in places and through best practice design enhancement of the current channel could be delivered by the project. This would ensure there are adequate buffers strips of vegetation to reduce sediment run off from land in addition to fencing to stop livestock accessing the river to reduce poaching and direct sediment input into the watercourse. However, given the small flows and low gradients, there are limitations as to what could be			



ES Chapter	Paragraph	Sub-	Environment Agency	Highways England Response	Status	Agreeme	ent likely?
	Reference	section	Comment			APP? <sup>1</sup>	IP?
				achieved in terms of morphological diversity.			
				Watercourse 3 near Lower Pool was observed during site visits as being typically dry. Further downstream and outside to the Scheme boundary this watercourse was a typical agricultural ditch/stream that has been modified by past land use and with areas of the bed covered in fine silt. However, there were short reaches were good and clean gravels were being washed clear. Options such as introducing buffers strips of vegetation to reduce sediment run off from land in addition to fencing to stop cattle accessing the river to reduce poaching and direct sediment input into the river. There may also be some opportunities to narrow the channel to improve flow and self-cleaning of fine sediments, creation of berms and marginal wetlands, and management of existing vegetation (e.g. thinning of overgrown sections and selected removal of undesirable shrubs and small trees). The removal of the weir at Watercourse 3 would result in the loss of Lower Pool which forms part of a Site of Biological Importance as well as being a			
				feature of Hilton Park a non-designated historic park that has been defined as			



ES Chapter	Paragraph	Paragraph Sub- Reference section Environment Agency Comment	Highways England Response	Status	Agreement likely?		
	Reference		Comment			APP?1	IP?
				Historic Parkland within the South Staffordshire Local Plan. A new length of channel would be provided for Watercourse 3 following the need to construct a new impoundment structure across Lower Pool. The diversion of Watercourse 3 would be informed by hydromorphological and ecology surveys to ensure that where enhancement on the existing channel is possible this is provided.  Watercourse 4 is similar to Watercourse 2. Watercourse 4 within the Scheme boundary is the furthest most upstream reach of the ditch/drain. However, the Scheme boundary around Watercourse 4 is very constrained and this prohibits any meaningful enhancement of the channel upstream (where there are a series of ponds) and downstream (Brookfield Farm).			
				Watercourse 5 within the Scheme boundary is tree lined and the surrounding land use is mainly agricultural and rough pasture. The river here has good habitat variety, such as pool/riffles, instream tree roots and good clean cobble/pebble substrate, however there are patches of silt – resulting from the agricultural land use. Shading of Watercourse 5 was high (90%), mainly			



ES Chapter	Paragraph	Sub-	Environment Agency	Highways England Response	Status	Agreement likely?		
	Reference	section	Comment			APP?1	IP?	
				resulting from bankside trees and shrubs. The clear span bridge proposed across this watercourse would ensure the diverse aquatic habitat remains the same. Furthermore, the shading expected from the bridge shall not exceed the current shading from bankside trees.				
Appendix 13.4 Water Framework Directive of the ES [APP- 203/ 6.3]	Annex B of Appendix 13.4	Mitigation measures	Annex B; Has some additional mitigation measures not mentioned in the report, including mammal ledges which are suitable mitigation for biological connectivity.  Following the explanation provided and the amendment to the WFD (prior to the submission of the DCO application), the EA is satisfied that mitigation measures are listed in the main body of the report.	Annex B of Appendix 13.4 Water Framework Directive of the ES [APP-203/6.3] has been reviewed to ensure that all mitigation measures are also described in the summary sections of the main body of the report.  Although Highways England recognises that mitigation for mammals is important, mammals are not a WFD biological quality element and therefore this is not directly relevant to the outcome of the WFD Assessment. An assessment of impacts on mammals has been presented in Chapter 8: Biodiversity of the Environmental Statement [APP-047/6.1] and associated appendices [TR010054/APP/6.3].	Agreed	Agreed	Agreed	
Appendix 13.4 Water Framework Directive of	Annex B of Appendix 13.4	Mitigation measures – over pumping	It also states that no mitigation measures are required for over-pumping on the Latherford Brook because they think there are no fish. We have records of	The Aquatic Invertebrates, Fish and Aquatic Macrophytes Report (Appendix 8.14 of the Environmental Statement [APP-186/ 6.3]) for this Scheme does describe a good community of fish in	Agreed	Agreed	Agreed	

Planning Inspectorate Scheme Ref: TR010054

Application Document Ref: TR010054/APP/8.8P(A)



ES Chapter	Paragraph	Sub-	•	Highways England Response	Status	Agreeme	ent likely?	
	Reference	section				APP? <sup>1</sup>	IP?	
the ES [APP- 203/6.3]			Bullhead 2km downstream so would expect evidence for this assumption.  Following Highways England's response and the amendment to the WFD (prior to the submission of the DCO application), the EA considers that appropriate mitigation measures for over-pumping are outlined in the ES and OEMP.	Latherford Brook. The report has been reviewed to ensure that Appendix 13.4 Water Framework Directive of the ES [APP-203/6.3] includes a summary of the most up to date information. Clarification on the mitigation proposed for fish during construction has been provided in the WFD Assessment, reiterating the mitigation is presented in Chapter 8: Biodiversity of the Environmental Statement [APP-047/6.1], and the OEMP [APP-218/6.11].				
				For example, if there is a need to overpump or flume Latherford Brook during the construction of the bridge (which may not be required given it is a clear-span structure), a fish rescue and removal would need to be completed. In addition, areas of the channel beyond the primary channel would need to be sectioned off with stop nets and fish captured within this area during the draw-down of water. Any water pumps used would need to be fitted with a fine mesh to stop fish being pulled though the pump in addition to a fisheries consultant monitoring the area of the pump abstraction to reduce the risk of fish entrainment. Captured fish should be kept in aerated holding facilities on the river bank until all fish have been				



ES Chapter	Paragraph	Sub-	<b>Environment Agency</b>	Highways England Response	Status	Agreeme	nt likely?
	Reference	section	Comment			APP?1	IP?
				captured. The fish should then be moved upstream of the construction works (approx. 100 m) where they would not be impacted and then released safely in to the watercourse. The construction work should only go ahead when the fisheries team/Ecological Clerk of Works have approved that all fish have been removed and with any consents from SCC and the EA. If over-pumping/fluming is required, water would be returned to the channel in the shortest possible distance downstream to minimise the depleted reach. No downstream impacts are predicted.			
Appendix 13.4 Water Framework Directive of the ES [APP- 203/ 6.3]	Section 5.3 Operation	Impact on Latherford Brook	No justification provided on why a 10m wide clear span bridge has been selected and what the detrimental impacts on the Latherford Brook will be.  Following the Highways England response provided, the EA agree that the bridge span has been justified and that the impacts on Latherford Brook are reflected in the WFD Assessment. However, the WFD Summary Report states that "the proposed new 10m width clear	Specialists in geomorphology/hydromorphology have been involved with the design of this structure. The issue is discussed in para 6.1.30 to 6.1.34 of Appendix 13.4 Water Framework Directive of the ES [APP-203/6.3]. Section 5 is only an introduction to potential impacts which could occur without mitigation in place. The assessment of the Scheme is presented in Annex B and summarised in Section 6. Paragraph 6.1.30 states: "Watercourse 5 (Latherford Brook) has been historically straightened, however,	Under discussion	High	High



ES Chapter	Paragraph	Sub-	Environment Agency	Highways England Response	Status	Agreeme	ent likely?
	Reference	section	Comment			APP?1	IP?
			span bridge would be detrimental to aquatic habitat, but less so than a culvert". In light of this we would like to clarify the details for the bridge.	there is evidence that the watercourse is returning to its natural form. At the location of the proposed crossing the watercourse is showing signs of lateral movement, most likely as a result of localised change in gradient, and secondary channels active during high flow events.			
				Culverting or straightening of the watercourse would result in further modification of the Latherford Brook at the crossing location, therefore representing a risk to the current WFD ecological and overall status. Therefore, it is recommended that the new link road crosses Watercourse 5 (Latherford Brook) supported on a 10 m clear-span bridge structure. This solution allows the naturally returning morphology of the waterbody to be retained as far as possible."			
				There is a primary (permanently wet) channel at this location and also a 'semi-dry' secondary channel within the floodplain. The current wetted river corridor of the existing primary channel at the crossing location is assessed to be approximately 14 m wide. This excludes the relic secondary channel at this location which would add an			



ES Chapter	Paragraph	Sub-	<b>Environment Agency</b>	Highways England Response	Status	Agreeme	nt likely?
	Reference	section	Comment			APP?1	IP?
				additional 4 m in width. Paragraph 6.1.34 goes on to state:			
				"Ideally, a structure at this location would be at least wide enough to encompass both the primary and secondary channels in their existing alignments (18 m). This would allow the channel to continue to function and evolve naturally, therefore having minimal impact on the hydromorphology of the channel. However, the watercourse is a low energy stream with relatively cohesive banks and therefore the channel planform does not naturally actively change. What is occurring at the crossing location is considered to be adjustment, triggered by historic anthropogenic modification (e.g. straightening), as the watercourse attempts to re-establish equilibrium. Taking this into account it is considered that an acceptable compromise for the width of the structure at this location would be a minimum width of 10 m. This would allow the primary channel to be accommodated with minimal modification to channel geometry. It is considered that there is limited residual risk that the modifications required to build the structure would result in sufficient acceleration of the secondary			



ES Chapter	Paragraph	Sub-	<b>Environment Agency</b>	Highways England Response	Status	Agreeme	nt likely?
	Reference	section	Comment			APP?1	IP?
				currents to cause significant morphological adjustments to the channel. The minimum 10 m width also allows for a 0.5 m buffer either side of the new channel cross-section to provide a residual floodplain. This buffer would allow for some lateral re-working of gravels as the channel adjusts to a new equilibrium post-construction."			
				The preliminary design for this structure was submitted as part of the draft DCO sent to the EA on 7 December 2020 for information.			
				As set out in Para 4.3.5 of the WFD summary report the impact on aquatic habitat would be as a result of the semienclosure of the currently open channel resulting in shading. There is also the potential for indirect habitat impacts resulting from changes in hydraulic and sedimentary flow conditions resulting from the floodplain narrowing and loss of riparian woody material inputs from the channel, but these would be minor.			
Appendix 13.4 Water Framework Directive of	Section 5.3 Operation	Impact on Latherford Brook	The current functional width of the Latherford Brook is 17 m so this would result in a loss of functional planform for the river	It is unclear what is meant by 'functional width.' If it is referring to function in terms of river channel movement laterally across the floodplain then Highways England disagrees that the river is naturally sufficiently powerful to	Agreed	Agreed	Agreed



ES Chapter	Paragraph	Sub-	Environment Agency	Highways England Response	Status	Agreeme	ent likely?
	Reference	section	Comment			APP?1	IP?
the ES [APP-203/ 6.3]			and this is not mentioned in this section.  Following the Highways England response provided, the EA is comfortable that the bridge span provided is appropriate.	cause planform change in response to secondary currents at this location. Paragraphs 6.1.30 to 6.1.34 of the report (as stated above) describe the river corridor and why a clear-span of 10 m is considered appropriate. This solution has been reached in the context that wider bridge spans are increasingly expensive, complicated to build and have a wider footprint. A compromise has been proposed that maintains the primary channel with minimal modification to channel geometry balanced against cost, land take and engineering considerations. Although not described in the WFD assessment, hydraulic modelling to determine flood risk changes as a result of this crossing of the Latherford Brook has been undertaken and is presented in Annex B (Hydraulic Model Report) of Flood Risk Assessment (Appendix 13.1 of the Environmental Statement [TR010054/APP/6.3]). The Flood Risk Assessment was provided to Environment Agency and LLFA for review on 20th November 2019.  Hydraulic modelling showed that a structure of around 3 m by 3 m would be sufficient to convey flows. A 10 m clear span is considerably greater than a			



ES Chapter	Paragraph	Sub-	<b>Environment Agency</b>	Highways England Response	Status	Agreeme	nt likely?
	Reference	section	Comment			APP?1	IP?
				minimum of 3 m. The proposal for a 10 m clear-span bridge is therefore being recommended to maintain the river corridor for the primary channel for hydromorphological and ecological reasons (e.g. in comparison to a culvert of standard dimensions required to manage flood risk only). It is also considered that a 10 m width would avoid development of the vena contracta effect through the bridge orifice, thereby avoiding natural erosion downstream.			
Appendix 13.4 Water Framework Directive of the ES [APP- 203/ 6.3]		Hydromorp hology	The reports provided have an insufficient hydromorphological assessment (considering all the elements of hydro-morphological quality elements). Flow impacts are only one element of hydromorphology. Culvert design does not mitigate the negative impacts of culverting on the loss of natural bank conditions, marginal vegetation, and sediment supply from banks etc.  The Environment Agency are not able to find any separate documents related to morphological assessment. However, the fish survey shows	The impact of culverting would be mitigated by the design of the culvert (to reduce adverse impacts on the hydromorphology of the watercourse and channel continuum), the design of diversions/enhancements to provide enhancement on existing modified channels, and by the creation of new drainage ditchcourses (and ecological ponds) (to compensate for the loss of riparian habitat, shading of existing channels etc.).  In general, due to the small size of watercourses that would be culverted by the Scheme there will be limited downstream transportation of coarse sediment. Although the channel of Watercourse 4 downstream of the A460 includes alternating (embryonic) lateral	Under discussion	High	High

Planning Inspectorate Scheme Ref: TR010054

Application Document Ref: TR010054/APP/8.8P(A)



ES Chapter	Paragraph	Sub-	Environment Agency	Highways England Response	Status	Agreeme	nt likely?
	Reference	section	Comment			APP?1	IP?
			the availability of the fish in this minor watercourses and it proves some morphological value exists in this watercourses, so the impacts of the scheme on this element need to be assessed.  The EA welcome the submission of WFD summary which we find is easier to understand. [EA to confirm whether they are content the sufficient hydromorphology assessment has been undertaken].	gravel bars (suggesting that flows are capable of transporting small diameter gravels), the location of the proposed culvert is between two sets of ponds near Brookfield Farm, which will significantly reduce the downstream transport of course material. Therefore, it is not expected that there would be any significant interruption of sediment supply as a result of the Culverts proposed for the Scheme.  All watercourses were surveyed (access permitting) and a summary of the hydromorphology of each watercourse was included in Appendix 13.4 WFD Assessment. Further surveys were undertaken in November 2020 and have informed recent discussions with the Environment Agency and the summary of the WFD Assessment.  A summary of the WFD Assessment has been produced which sets out the impact on each of the WFD criteria for each watercourse, how this impact is mitigated and where this is secured by the DCO. This was submitted to the EA for comment on 22 December 2020.			
Appendix 13.4 Water Framework		Long-term impacts of	The WFD assessment indicates that, based on the current understanding of the Scheme,	The impact of culverts would be reduced by the invert of the culvert being sunken beneath the existing bed level so that a	Under discussion	High	High



ES Chapter	Paragraph	Sub-	Environment Agency	Highways England Response	Status	Agreeme	ent likely?
	Reference	section	Comment			APP? <sup>1</sup>	IP?
Directive of the ES [APP- 203/ 6.3]		the Scheme	only minor and localised temporary and permanent impacts to WFD relevant bodies are expected providing the mitigation measures embedded in the design with regards to the design of drainage systems, new watercourse crossings, and outfalls, and construction phase mitigation measures are implemented. There is however no assessment to show that these permanent minor impacts will have the potential to adversely impacts the water course in the long run.  [EA to confirm whether they are content that long term impacts have been appropriately assessed]	naturalised bed can form through the structure helping to maintain channel continuum with no gradient step changes that can interrupt any coarse sediment transport or encourage erosion of the bed, see paragraph 13.8.22 of Chapter 13 of the ES [APP-052/6.1] and paragraphs 1.2.13 to 1.2.18 of Appendix 13.4 WFD Assessment [APP-203/6.3]. The base of each culvert would be sunk a minimum of 300 mm below the current bed level and the invert backfilled with excavated bed material or a suitable grade substrate [see drawings in Annex C of Appendix 13.4 WFD Assessment]. This is set out in the OEMP, Table 3.4, D-WAT2 to D-WAT4 and secured through Requirement 3 of the draft DCO. Culverts have also been sized appropriately for flood risk taking account of the 300 mm backfill of new material so that there is no significant constriction or narrowing that may lead to the accumulation of sediment upstream due to afflux, or starving the channel downstream of sediment leading to excessive bed scouring. Separate mammal tunnels are also proposed.  Highways England agrees that despite designing the culverts to reduce impacts			



ES Chapter	Paragraph	Sub-	Environment Agency	Highways England Response	Status	Agreeme	ent likely?
	Reference	section	Comment			APP?1	IP?
				on flows, bed continuum and any sediment transport processes, there will also be the loss of riparian habitat. This is considered in Chapter 13 of the ES [paragraphs 13.9.87-92], Chapter 8 of the ES, and Appendix 13.4 WFD Assessment [paragraphs 6.1.22-25 and 6.1.30-35].  To mitigate for the loss of riparian habitat, the Scheme proposes to create 483 m (corrected from 408 m reported) of new ditchcourses as part of the drainage networks. In addition, the 483 m (corrected from 408 m reported) of new ditchcourse does not include the new channels proposed for Watercourse 2 (where it is diverted) and Watercourse 3 (due to the relocation of the impoundment to Lower Pool), which will also be designed to improve upon the current channel form, with the lengths provided to be confirmed through detailed design. Full details of the balance of impact and mitigation, including estimates for the length of channel diversions/realignments have now been provided in Tables 3 and 4 in Appendix B. Watercourse enhancements of equivalent or greater length than the culverts proposed have been included where feasible.			



Reference section Comment  Commitment D-WAT6 of the revised (Deadline 4) OEMP [APP-218/6.11 and subsequent revisions] states that "The design of new ditches would be informed by a geomorphologist and ecologist and would include where practicable 'natural' features such as a sinuous low flow channel (albeit perhaps along a straight corridor) incorporating shallow berms and occasional sections where the channel is narrowed to improve flow. Where these ditches connect with the existing watercourse the hydromorphology of the receiving watercourse must be taken into account
(Deadline 4) OEMP [APP-218/6.11 and subsequent revisions] states that "The design of new ditches would be informed by a geomorphologist and ecologist and would include where practicable 'natural' features such as a sinuous low flow channel (albeit perhaps along a straight corridor) incorporating shallow berms and occasional sections where the channel is narrowed to improve flow. Where these ditches connect with the existing watercourse the hydromorphology of the receiving
in the design. The ditchcourses would also be suitably landscaped and their margins planted to provide suitable riparian habitat to compensate for new culverting proposed by the Scheme. Ditchcourses will be designed so that they are sustainable and self-regulating, and so that ecology that develops in the new lengths of channels will not be impacted by future maintenance works. Future maintenance of these ditches will take into account their biodiversity function as well as drainage requirements."  Further information is provided in



ES Chapter	Paragraph	Sub-	Environment Agency	Highways England Response	Status	Agreeme	ent likely?
	Reference	section	Comment			APP?1	IP?
				Appendix 13.2: Drainage Strategy [APP-201/6.3], and Appendix 13.4 of the ES [APP-203/6.3]. The design of new ditches would be informed by a geomorphologist and would include where practicable 'natural' features such as a sinuous low flow channel incorporating shallow berms and occasional sections where the channel is narrowed to improve flow.  In addition to the above, Watercourse 2 would be realigned further to the north of its current course, and a new length of channel would be provided for Watercourse 3 following the need to construct a new impoundment structure across Lower Pool. The course of both are illustrated on Figure 2.1 of the ES Draft Environmental Masterplan Overview with detailed design to follow at a later stage. The design of the diversion to Watercourse 2 and new channel for Watercourse 3 would be informed by hydromorphological and ecology surveys to ensure that where enhancement on the existing channel is possible this is provided [see paragraph 5.4.13 of Appendix 13.4: WFD Assessment]. This is secured through the OEMP in commitments D-WAT2 and D-WAT3. In particular, it is stated that			



ES Chapter	Paragraph	Sub-	<b>Environment Agency</b>	Highways England Response	Status	Agreeme	ent likely?
	Reference	section	Comment			APP?1	IP?
				'The design will follow best practice to maintain flow, stream processes and ensuring flood risk is not worsened downstream, whilst seeking to provide morphological and ecological enhancement on current channel form. Uniform, artificial channels will be avoided, in favour of more natural designs.'  As stated earlier, to support the interpretation of the environmental commitments made and to help illustrate what the proposals aspire to provide, we have prepared an additional figure, Figure 1: Proposed Watercourses appended to this SoCG. We would also reiterate that it has not been proposed through the DCO to disapply Land Drainage Consent and thus through this regulatory process, during which we assume the Environment Agency would be a consultee to SCC (as LLFA) regarding WFD matters, statutory consultees will have the opportunity to comment on the final proposals for ditchcourse, channel diversion and realignment design.  Highways England assumes that the final sentence of the Environment Agency's query relates to the need to support the future improvement			



ES Chapter	Paragraph	Sub-	Environment Agency	Highways England Response	Status	Agreement likely?	
	Reference	section	Comment			APP?1	IP?
				objective of the WFD. This is addressed in the technical response provided above that considered the proposed mitigation and compensation measures.			
				Design changes as submitted to the ExA on 9 October 2020 reduce the total area of the Scheme by reducing the size of M54 Junction 1 and reducing the width of the link road, this has resulted in a reduction in the total length of culverting proposed from 355 m to 323 m (noting that the length of bank of Watercourse 5 Latherford Brook affected by the proposed bridge is 30 m). This is assessed in the ES Addendum, which was submitted to the Planning Inspectorate in 9 October 2020 [AS-118/8/6]. Though the reduction in culverting is a positive change, Highways England acknowledge that is would not change the overall outcome of the assessment as reported in Chapter 13: Road Drainage and the Water Environment of the ES [APP-052/6.1], Chapter 8: Biodiversity of the ES [AS-025/6.1], or Appendix 13.4: WFD Assessment [APP-203/6.3].			
		,		A summary of the WFD Assessment has been produced which sets out the impact on each of the WFD criteria for each watercourse, how this impact is			

Planning Inspectorate Scheme Ref: TR010054 Application Document Ref: TR010054/APP/8.8P(A)



ES Chapter	Paragraph	Sub-	<b>Environment Agency</b>	Highways England Response	Status	Agreement likely?	
	Reference	section	Comment			APP?1	IP?
				mitigated and where this is secured by the DCO. This was submitted to the EA for comment on 22 December 2020.			
Appendix 13.4 Water Framework Directive of the ES [APP- 203/ 6.3]		Impact on improveme nts to Saredon Brook.	The Environment Agency believe that the scheme will have an impact on mitigations measures identified by the Environment Agency to improve Saredon Brook under WFD. This is because the culverted watercourse would impact on the measures including:  • retain marginal aquatic and riparian habitats (channel alteration)  • preserve and where possible enhance ecological value of marginal aquatic habitat, banks and riparian zone  • preserve and, where possible, restore historic aquatic habitats, and  • increase in-channel morphological diversity  [EA to confirm whether they are now content that the Scheme would not impact on mitigation	Watercourses 3-5 as shown on Figure 13.1B [AS-029/6.2] of the ES are within the Saredon Brook WFD water body catchment. Paragraph 6.2.5 of Appendix 13.4 WFD Assessment [APP-203/6.3] states "It is acknowledged that the culverts proposed for Watercourse 3 and Watercourse 4, and the outfalls to Watercourse 5 (Latherford Brook) are potentially inconsistent with the above mitigation measures proposed by the Environment Agency to improve the status of some WFD parameters of this water body. However, the physical impact of these structures would be very localised in nature and affecting the first order and minor channels of headwater tributaries, rather than the main stem of the water body. The impact would also be compensated by the creation of new ditchcourses as part of the highway drainage system, but designed to best practice and linking existing green corridors with proposed treatment and attenuation ponds along the Scheme." In addition, and not explicitly mentioned in Appendix 13.4 WFD Assessment [APP-203/6.3], the Scheme will also extend	Under discussion	High	High



ES Chapter	Paragraph	Sub-	Environment Agency	Highways England Response	Status	Agreement likely?	
	Reference	section	Comment			APP?1	IP?
			measures identified for Saredon	the channel of Watercourse 3 where the			
			Brook under WFD]	impoundment for Lower Pool is			
				relocated (refer to Figure 1 appended to			
				this SoCG) which provides further			
				compensation for the proposed 55 m			
				culvert. Highways England are not			
				aware of any specific Environment Agency led initiatives to implement			
				these mitigation measures within the			
				Scheme boundary, but where possible			
				the views of the Environment Agency			
				could be taken into account where new			
				ditchcourses or other channels are			
				being created by the Scheme. The			
				overall effect of the Scheme is to			
				provide a net gain in new watercourse			
				channel/riparian habitat within the			
				Saredon Brook Catchment. In total 241			
				m of new ditchcourse channel will be			
				provided as shown in the Table 2, Appendix B of this SoCG. Table 4			
				provides full details of the net balance of			
				all relevant mitigation pertaining to			
				proposed culverts and bridges within the			
				Saredon Brook (Source to River Penk)			
				WFD water body catchment. Overall, it			
				is predicted and reported in Appendix			
				13.4 WFD Assessment [APP-203/6.3]			
				that the Scheme will not prevent			
				improvement of the Saredon Brook from			
				Source to River Penk			
				(GB104028042571) WFD water body.			



ES Chapter	Paragraph		Environment Agency	Highways England Response	Status	Agreement likely	
	Reference	section	Comment			APP?1	IP?
				Please refer to commitments D-WAT2-7 and D-BIO1 in Table 3.4 of the latest version of the OEMP (December 2020) for details of the mitigation proposed with regards to the design of culverts, ditchcourses from treatment ponds, and diversions and realignments of watercourses.  A summary of the WFD Assessment has been produced which sets out the impact on each of the WFD criteria for each watercourse, how this impact is mitigated and where this is secured by the DCO. This was submitted to the EA for comment on 22 December 2020.			
Chapter 14:Climate [APP-053/ 6.1], Appendix 13.1 Flood Risk Assessment [APP- 200/6.3] and Appendix 13.2: Drainage Strategy	-	Climate change allowance	The EA is content that the climate change provisions included within the drainage design and the flood risk mitigation proposals take account of latest UK Climate Projections.	Climate change allowance agreed with the EA and LLFA as reported in the Environmental Statement, Appendix 13.1 [APP-200/6.3] and Appendix 13.2 [APP-201/6.3].	Agreed	Agreed	Agreed



ES Chapter			Highways England Response	Status	Agreement likely?		
	Reference	section	Comment			APP?1	IP?
[APP- 201/6.3].							
Chapter 15: Assessment of Cumulative Effects [APP- 054/6.1]		Cumulative assessmen t	The EA is content that the Environmental Statement appropriately assesses the cumulative effects of the Scheme and that impacts would be managed through adherence to mitigation measures detailed in the OEMP.	Delivery of the OEMP [APP-28/6.11] is a Requirement in the draft DCO.	Agreed	Agreed	Agreed



## 3.3 Issues related to other documents

3.3.1 The table below shows those matters which have been agreed or yet to be agreed by the parties, including a reference number for each matter, and the date and method by which it was agreed. The document reference column is included where the matter pertains to a specific section of a document submitted as part of the Application or following submission. This column is left blank where there is no document reference for the issue.

**Table 3.2: Issues Related to Other Relevant Documents** 

Section	Paragraph reference	Sub-section	Environment Agency Comment	Highways England Response	Status	Agreement likely (APP)?2	Agreement likely (IP)?
OEMP [APP- 218/6.11] Section 4.2 Consents and permission s	Table 4.1	Consents and Agreements	The EA are content that there are no Main Rivers directly affected by the Scheme. Any works to floodplains can be considered through the Land Drainage Consent application procedure.	A meeting regarding Water and drainage consents was held on 21/01/20 with AECOM and LLFA to inform Table 4.1 of the OEMP which is also captured within the Consents and Agreements Position Statement [APP-020/3.3.].	Agreed	Agreed	Agreed
OEMP [APP- 218/6.11] Section 4.2 Consents and permission s	Table 4.1	Consents and Agreements	The EA is content that the appropriate consents and licences which may be required to construct the Scheme are outlined in Table 4.1 of the OEMP [APP-218/6.11] along with the correct consenting authority.	A meeting regarding Water and drainage consents was held on 21/01/20 with AECOM and LLFA to inform Table 4.1 of the OEMP which is also captured within the Consents and Agreements Position Statement [APP-020/3.3.].	Agreed	Agreed	Agreed

<sup>&</sup>lt;sup>2</sup> Indication on likelihood that the matter will be agreed by the close of the Examination period as rated by the Applicant (app) and the Interested Party (IP). Dark green = agreed, Light green = high likelihood of agreement, yellow = medium likelihood of agreement, red = low likelihood of agreement. Inserted as one column here as most issues raised already agreed.

Planning Inspectorate Scheme Ref: TR010054

50



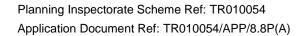
Paragraph eference	Sub-section	Environment Agency Comment	Highways England Response	Status	Agreement likely (APP)?2	Agreement likely (IP)?
		We agree that a temporary EPR water or ground discharge permit might be required if there is a need to dispose of waste waters or sewage during construction. Also, a WRA dewatering permit / water abstraction licence may also be required in case of high watertable for footings / foundations.  Additionally, discharge/Impoundment/Abstraction licencing that may be required should be able to avoid any significant detrimental impact via the adoption of fairly standard mitigation practices, so is unlikely to cause undue delays. Fish Rescue/Translocation licencing is generally a straightforward process and is unlikely to be refused providing appropriate methodologies are adhered to.  The EA believe that there is a high likelihood that agreement will be reached regarding the various consents that will be required further to this DCO.	Highways England welcomes the EA's agreement in relation to the high likelihood that consents and licences will be agreed upon if approval of the draft DCO is granted.  Further discussions with the EA, regarding consents and permissions, will be undertaken as the detailed design of the Scheme progresses.  Delivery of the OEMP [APP-218/Volume 6.11] is a Requirement in the draft DCO.			



Section	Paragraph reference	Sub-section	Environment Agency Comment	Highways England Response	Status	Agreement likely (APP)?2	Agreement likely (IP)?
OEMP Table 4.1 [APP-218/6.11] Section 4.2 Consents	and Agreements (Waste)	The EA is content that waste management permits and formal exemptions outlined in Table 4.1 of the OEMP [APP-218/6.11] are appropriate.	Highways England welcomes the EA's agreement in relation to the high likelihood that consents will be agreed upon if approval of the draft DCO is granted.	Agreed Agreed	Agreed		
and permission s			The EA believe that all considerations of production, movement and handling of waste have been considered. The construction will of course have to comply with relevant waste regulation (incl. DoWCoP) when handling, transporting, treating or disposing of Controlled Waste.  The EA confirm that there is a high likelihood the outlined	Further discussions with the EA will be undertaken as the detailed design of the Scheme progresses.  Delivery of the OEMP [APP-218/6.11] is a Requirement in the draft DCO.  Highways England note the three month time period for the determination of consents.			
			righ likelihood the outlined consent and permits would be granted.  Please be minded, regarding permits, it is at least a threemonth time period for determination of consents. Due to this, ensure enough time is factored in when applying for permits.				



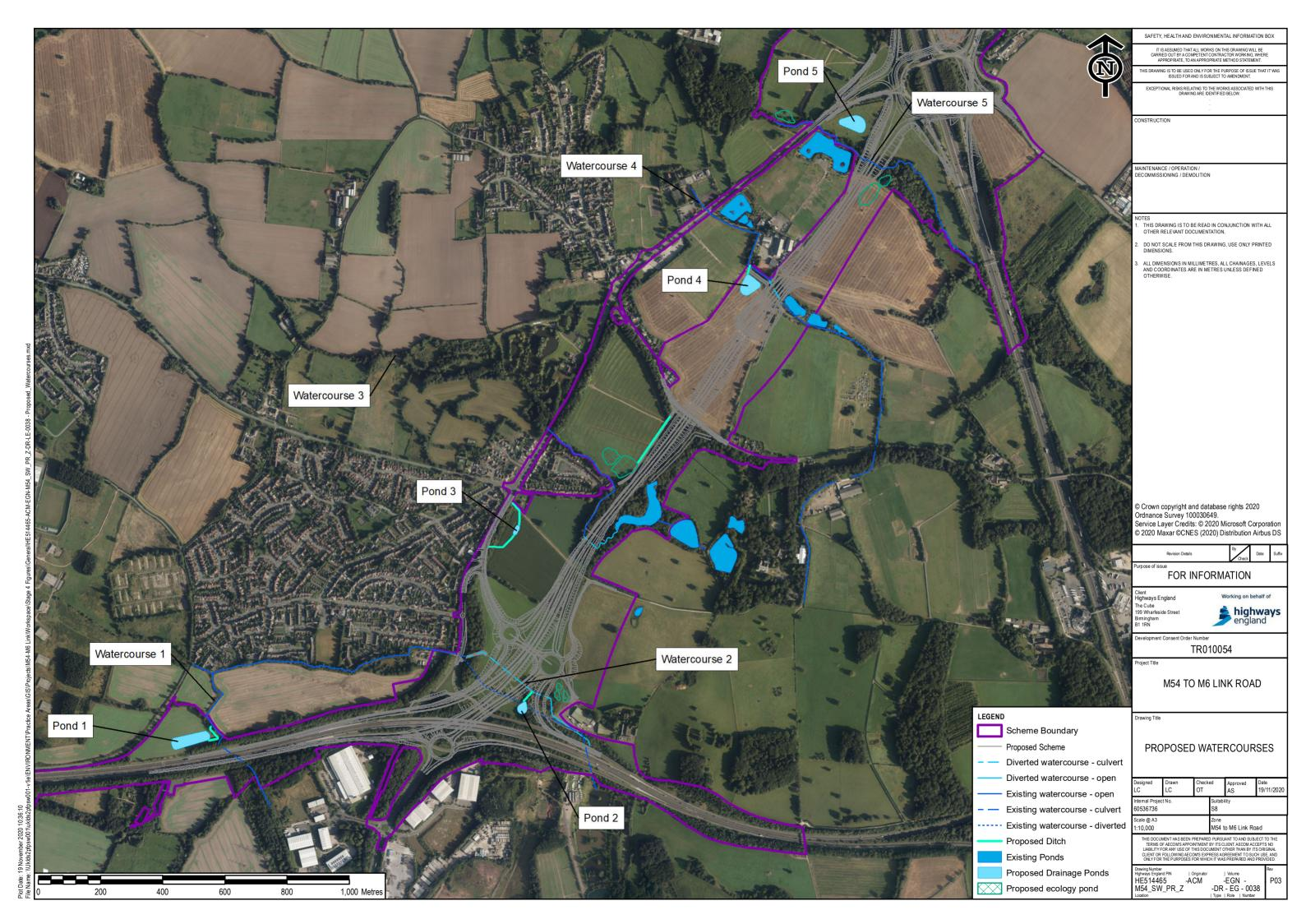
Section	Paragraph reference	Sub-section	Environment Agency Comment	Highways England Response	Status	Agreement likely (APP)?2	Agreement likely (IP)?
Draft DCO [AS- 075/3.1]	-	Articles and Requirement s of the draft DCO	[The EA to provide comments on the Articles and Requirements of the draft DCO including whether future procedures for approval of detail are appropriately outlined or confirm that the EA have no comments.]	The Applicant has not received any comments on the Articles or Requirements of the draft DCO.	Under discussion	High	High





## Figure 1







## Appendix A - Initials and details of individuals involved

Initials	Name	Role or Discipline	Organisation
AB	Andrew Brookes	Hydromorphology	AECOM
AMM	Anne Marie Mcloughlin	Planning Specialist	Environment Agency
AS	Amy Spencer	Deputy Environment Lead	AECOM
CA	Chris Archer	Flood Risk Officer	Staffordshire County Council
DH	Diane Harrower	Water Quality	AECOM
DL	Dave Last	Project Manager	AECOM
DT	Dyfan Thomas	Highways	Amey
GB	Gail Boyle	EIA & Land Rights Advisor	Planning Inspectorate
НН	Hannah Howe	Flooding/Water	AECOM
IC	Ian Cook	Flood Risk	Environment Agency
JF	Jane Field	Planning Specialist	Environment Agency
JD	Jim Davies	Planning Specialist	Environment Agency
KH	Karen Hall	Environment Officer	Environment Agency
KY	Karen Yates	Flood Risk	Environment Agency
NW	Neil Williams	Associate Geomorphologist	AECOM
ОТ	Owen Tucker	Road Drainage/Water Quality Lead	AECOM
PG	Paul Gethins	Planning Specialist	Environment Agency
РВ	Petrina Brown	Biodiversity/Fisheries	Environment Agency
RB	Richard Brandsma	Groundwater/Contam Land	Environment Agency
SB	Sally Ball	Flood Risk	Environment Agency
SBa	Sally Barnett	Highways/Drainage Design	AECOM
SBI	Sarah Blackburn	Groundwater/Contaminated Land	AECOM
SV	Sangeetha Viswan	Geomorphology Specialist	Environment Agency
ТВ	Tom Bennett	Former Stakeholder Lead	Amey
TP	Tamara Percy	Environmental Lead	AECOM



## Appendix B – Further analysis to support the Applicant's response

Table 1: GIS analysis of digital Ordnance Survey maps, digital river networks, and data from Highways Agency Drainage Data Management System (HADDMS))

Penk from Source to Saredon Brook (GB104028046740)	Length (m)	Saredon Brook from Source to River Penk (GB104028042571)	Length (m)
Estimated total length of tributaries (incl. existing culverts)	28618	Estimated total length of tributaries (incl. existing culverts)	11485
Estimated total length of existing culverts on tributaries	3148	Estimated total length of existing culverts on tributaries	491
Published length of the water body in the RBMP	14000	Published length of the water body in the RBMP	25000
Estimated total channel length within whole water body catchment	42618	Estimated total channel length within whole water body catchment	36485
Estimated total channel length within whole water body catchment minus existing culverts	39470	Estimated total channel length within whole water body catchment minus existing culverts	35994
Total length of new culverts proposed by the Scheme (but excluding new ditchcourses and channel diversions/realignments)	218	Total length of new culverts proposed by the Scheme (but excluding new ditchcourses and channel diversions/realignments)	105
Penk from Source to Saredon Brook (GB104028046740)	Percentage of watercourse (%)	Saredon Brook from Source to River Penk (GB104028042571)	Percentage of watercourse (%)
Estimated % Scheme culverting of		F () ( 10/ 0 )	
Watercourse 2 as proportion of length of Watercourse 2	4.07	Estimated % Scheme culverting of Watercourse 3 as proportion of length of Watercourse 3	1.02
length of Watercourse 2 Estimated % Scheme culverting of Watercourse 2 as proportion of WFD water body published length	4.07	Watercourse 3 as proportion of	1.02 2.26
length of Watercourse 2 Estimated % Scheme culverting of Watercourse 2 as proportion of		Watercourse 3 as proportion of length of Watercourse 3 Estimated % Scheme culverting of Watercourse 4 as proportion of	



Table 2: Comparison of watercourses crossing structure length and the length of new drainage ditchcourses within each watercourse sub-catchment

Water Body Catchment	Watercourse	Proposed Culvert/Bridge Length (approx. m)	Proposed New Ditchcourse Channel (approx. m)	Comparison of watercourses crossing structure length and the length of new drainage ditches within each watercourse sub-catchment (approx. m)
Penk from Source to Saredon Brook (GB104028046740)	1	0	75	+75 of channel
Penk from Source to Saredon Brook (GB104028046740)	2	166 + 52	32	-186 of channel
Saredon Brook from Source to River Penk (GB104028042571)	3	55	280	+225 m of channel
Saredon Brook from Source to River Penk (GB104028042571)	4	50	96	+46 m of channel
Saredon Brook from Source to River Penk (GB104028042571)	5	30	0	-30 m of channel (bridge abutments)
				Total + 241 m of new channel

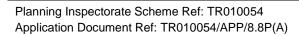




Table 3: M54 Watercourse Impacts from Proposed Culverts/Bridges – River Penk Catchment

Watercourse	Impacts	Approx. Impact Length (m)	Structure Env. Design Considerations	Mitigation and Compensatory Enhancement (lengths all approx. and in m)	Net length impact (lengths all approx. and in m)
Watercourse 2	Approx. 335 m of existing channel will be lost to the scheme for the construction of the new M54 Junction 1 and replaced with:  - 166 m long 1.2 m high x 2 m wide box culvert.  - 52 m long 1.2 m diameter circular culvert under junction entry slip road.  - Realignment lengthening of Watercourse 2 to the north upstream of new junction. This realignment will be undertaken during detailed design. Currently estimated to be 65-80m length.  - A short open section between the mainline and the slip road c. 10 m in length.	335 m (218 m new culverts)	Invert recessed by a minimum of 300 mm for bed continuity.  Realignment to minimise culvert length. Supports mitigation of historically straightened channel.	It is proposed that the realigned channel upstream of the new junction (approx. 65 m – lower estimate) and the new open channel downstream of the new junction (approx. 90 m) will be designed to enhance existing channel form/ character.  Downstream the existing woodland channel will be retained but flow will be diverted along a new course (approx. 90 m).  Approx. 10 m of open channel between mainline and slip road but connected to Pond 2 via 32 m of new ditch.  3no. new ecology ponds will also be created to the north of the realigned Watercourse 2 upstream of the new junction. 600 mm dia. mammal tunnels also proposed.  Realignment design will be informed by hydromorphological / ecology surveys to ensure that where enhancement on the existing channel is possible this is provided [see para. 5.4.13 of Appendix 13.4: WFDa]. Secured through OEMP commitment D-WAT2 stating 'The design will follow best practice to maintain flow, stream processes and ensuring flood risk is not worsened downstream, whilst seeking to provide morphological and ecological enhancement on current channel form. Uniform, artificial	Approx. 148 m of channel lost but new channel will be enhanced over existing and approx. 90 m of redundant channel in woodland north of new junction will be retained. There will also be the creation of new ponds.

Planning Inspectorate Scheme Ref: TR010054 Application Document Ref: TR010054/APP/8.8P(A)



Watercourse	Impacts	Approx. Impact Length (m)	Structure Env. Design Considerations	Mitigation and Compensatory Enhancement (lengths all approx. and in m)	Net length impact (lengths all approx. and in m)
				channels will be avoided, in favour of more natural designs.'	

Table 4: M54 Watercourse Impacts from Proposed Culverts/Bridges – Saredon Brook Catchment

Watercourse	Impacts	Approx. Impact Length (m)	Structure Environmental Design Considerations	Mitigation and Compensatory Enhancement (lengths all approx. and in m)	Net length impact (lengths all approx. and in m)
	1.2 m diameter circular culvert	55	Invert recessed by 300 mm (at mid- point) for bed continuity.	Approx. 280 m new ditch habitat created upstream and downstream of Pond 3.  Approx. 100 m of new channel for	
Watercourse 3	Modification of online small ornamental lake (Lower Pool) resulting in partial loss of lake but opportunity for creation of new channel c. 100-120 m (depending on detailed design)	100 (lower estimate)	Supports restoration of impounded online pond to naturalised watercourse.  Realignment to minimise culvert length, supports mitigation of historically straightened channel.	Watercourse 3 will be created due to the modifications to Lower Pool. This provides an opportunity to improve the overflow from the lake that is currently overgrown and silted up.  Two new ecological mitigation ponds and a new ditch (unconnected to local watercourses) to be created downstream of Dark Lane but close to Watercourse 3.  600 mm diameter mammal tunnel proposed.	Approx. 325 m of new channel and riparian habitat gained plus two new ecology ponds and a ecology mitigation ditch.





Watercourse	Impacts	Approx. Impact Length (m)	Structure Environmental Design Considerations	Mitigation and Compensatory Enhancement (lengths all approx. and in m)	Net length impact (lengths all approx. and in m)
Watercourse 4	1.2 m diameter circular culvert	50	Invert recessed by 300 mm (at mid- point) for bed continuity.	Approx. 96 m of new ditch proposed upstream and downstream of Pond 4. 600 mm diameter mammal tunnel proposed.	Approx. 46 m of new channel and riparian habitat gained.
Watercourse 5	10 m (minimum) span bridge	30	Bridge with a minimum span width defined from ecological and hydromorphological process analysis.	Three new ecological mitigation ponds are proposed, two upstream of the new link road to the south of the channel, and one downstream of the A460 to the north of the channel.	Approx. 30 m of channel affected by the new bridge structure.